Williams Run Watershed Assessment Venango County, PA



Prepared for: South Sandy Creek Watershed Association August 2007

> Prepared by: Jennifer Hedglin Wildlife Biologist

Funded by a grant from the Coldwater Heritage Partnership



Table of Contents

Acknowledgements	
Overview	1
Goals	1
Sources of Data	1
Watershed Description	
Location & Size	2
Topography	2
Geology	2 2
Soils	3
Wetlands	5
Biology	
Vegetation	6
Wildlife	7
Species of Special Concern	7
Land Use	8
Climate	8
Demographics & Population Centers	8
Existing & Potential Uses of Watershed	8
Unique or Outstanding Features	9
Data & Recommendations	
Water Sampling	9
Macro-Invertebrate Sampling	13
Fish Sampling	13
Abandoned Mine Drainage & Abandoned Mine Lands	14
Riparian Vegetation	17
Illegal Dumps	17
Invasive Species	17
Public Participation	17
Conclusion	18
References	19

Tables

1.	Township Drainage Within Williams Run Watershed	2
2.	Surface Rocks Found In Williams Run Watershed	2
3.	Soil Types Found Within Williams Run Watershed	4
4.	Wetland Acreage and Description Based on National	
	Wetlands Inventory Codes	5
5.	Species of Special Concern Found Within South Sandy	_
	Creek Watershed	7
6.	Demographics	8
7.	Summary Table of Water Quality Data for Williams Run	
	Watershed	11
8.	Location & Description of Water Sampling Points	12
9.	Summary Table of Major Impacts to Water Quality within	
	Williams Run Watershed	13
10	. Fish Sampling Data on Williams Run	17
11	. Fish Sampling Data on Tributary #51365 (East Branch) to Williams	
	Run at Latitude 41° 16' 32" Longitude 079° 56' 53"	18

Maps

- 1. Location of Williams Run Watershed in Venango County
- 2. Location of State Game Lands in Williams Run Watershed
- 3. Confirmed Location of Brook Trout in South Sandy Creek Watershed
- 4. Location of Water Sampling Points in Williams Run Watershed

Appendix

- 1. Water Sampling Data
- 2. Macro-Invertebrate Data Sheets

Special Thanks To:

South Sandy Creek Watershed Association
Pennsylvania Department of Environmental Protection – Bureau of Abandoned
Mine Reclamation
Pennsylvania Fish and Boat Commission
Pennsylvania Game Commission
Venango Chapter of Pennsylvania Senior Environmental Corps
Venango County Conservation District
Analytical Testing Services, Inc.
Best Printing of Oil City
Mineral Township
All private landowners

Photos were taken by Jennifer Hedglin.

Funding was provided by the Coldwater Heritage Partnership – a cooperative of the PA Council of Trout Unlimited, PA Department of Conservation and Natural Resources, PA Fish and Boat Commission, and the Western PA Watershed Program.







Overview

Newly formed in 2004, the South Sandy Creek Watershed Association (SSCWA) is a citizens group concerned about the past, present, and future of the South Sandy Creek Watershed. Their mission is "to preserve, maintain, and restore the land, air, and water through community involvement and education." Guided by a 7-member Board of Directors, the group has grown to include 50 members.

Board of Directors
Valerie Tarkowski, President
Chuck Woods, Vice President
Scott Fleming, Secretary
Richard McClung, Treasurer
Fred Krizinsky, Director
Larry Wheeler, Director
Steve Overholt, Director

To aide in accomplishing their mission, SSCWA was awarded a Coldwater Heritage Partnership (CHP) grant in 2006 to prepare a watershed assessment for the Williams Run Watershed, a sub-watershed to South Sandy Creek.

Goals

The goals of the Williams Run Watershed Assessment are:

- ✓ To collect water quality data
- ✓ To organize & compile data from previous sampling
- ✓ To identify all impacts affecting the watershed
- ✓ To inform & include the community of the work that is/will be done in the watershed
- ✓ To form & strengthen partnerships with various agencies
- ✓ To prepare a formal assessment that documents the findings & plans for the watershed

The plan will then be used to help prioritize and organize projects within Williams Run Watershed as work continues towards protection and remediation of this resource of both Venango County and the Commonwealth of Pennsylvania. This document should be an evolving plan of action for the Williams Run Watershed by updating the included information as projects are completed and more data is collected.

Sources of Data

The following groups and agencies have provided data for this study.

- Pennsylvania Department of Environmental Protection Bureau of Abandoned Mine Reclamation (BAMR)
- Pennsylvania Fish and Boat Commission (PFBC)
- Venango Chapter of Pennsylvania Senior Environmental Corps (PaSEC)

Watershed Description

Location & Size

Williams Run Watershed is located in Venango County, Pennsylvania (see Map 1) and includes sections of Irwin, Mineral, and Victory Townships. The headwaters of Williams Run originate in Irwin Township, near the intersection of Georgetown and Millbrook Roads, and flows northeast for approximately 5.55 miles to its confluence with South Sandy Creek in State Game Lands (SGL) #39.

Williams Run Watershed drains approximately 4,010 acres with the majority of the watershed in Irwin Township (see Table 1 below).

Township	Total Acres	Acres Included In
		Williams Run Watershed
Irwin	19,316.5	2,981.7
Mineral	14,366.0	891.2
Victory	13.235.8	137.2

Table 1. Township Drainage Within Williams Run Watershed

Topography

The watershed is shown on the Polk and Barkeyville quadrangles of the United States Geological Survey (USGS) maps. While located in the Allegheny Plateau, topography of the watershed ranges from gently rolling hills at the headwaters to steep forested ravines through most of SGL #39. Elevations range from 1,540 feet to 1,160 feet, for a total vertical drop of approximately 380 feet over the length of Williams Run.

Geology

Sedimentary rocks, such as sandstone, shale, and siltstone, are located beneath Venango County. A brief description of the surface rocks is provided in Table 2.

 Time Period
 Group
 Description

 Mississippian
 Pocono
 Sandstone, conglomerate, some shale Lowest lying

 Pennsylvanian
 Pottsville
 Sandstone, small amount of shale Second lowest formation

 Pennsylvanian
 Allegheny
 Coal, shale, some clay & sandstone, and limestone in

southern part of the county Highest lying (closest to surface)

Table 2. Surface Rocks Found In Williams Run Watershed

Source: Churchill, Norman J., Donald P Hipes, and Franklin S. Ackerman. 1975. Soil Survey of Venango County, Pennsylvania. United States Department of Agriculture Soil Conservation Service, Washington, D.C. 86 pp.

Soils

The following soil information was reported by Churchill, 1975.

The majority of Williams Run Watershed lies within the Hanover-Alvira association, however, a small portion of the headwaters lies within the Canfield-Ravenna association. The Hanover Series is characterized by deep, nearly level to very steep, moderately well drained and well drained soils on uplands. In winter and spring, the water table is at an average depth of 18-36 inches, which creates the limitation of a seasonal high water table. The Alvira Series is characterized by deep, nearly level to sloping, somewhat poorly drained soils on uplands. In winter and spring, the water table is at an average depth of 6-18 inches, which creates the limitation of a seasonal high water table. The native vegetation of both the Hanover and the Alvira Series is mostly mixed oaks, maple, ash, and black cherry.

The Canfield Series is characterized by deep, gently sloping to moderately steep, moderately well drained soils on uplands. In winter and spring, the water table is at an average depth of 18-36 inches, which creates the limitation of a seasonal high water table. The Ravenna Series is characterized by deep, nearly level to sloping, somewhat poorly drained soils on uplands. In winter and spring, the water table is at an average depth of 6-18 inches, which creates the limitation of a seasonal high water table. The native vegetation of both the Canfield and the Ravenna Series is mostly mixed oaks, maple, ash, and black cherry.

Twenty soil types were mapped within the Williams Run Watershed and are listed in Table 3 along with approximate acreage and limitations.

Table 3. Soil Types Found Within Williams Run Watershed

Soil Symbol	Soil Name	Approx. Acreage	Limitations
AIA	Alvira silt loam	114.01	Restricted permeability Seasonal high water table
AIB	Alvira silt loam	1118.18	Restricted permeability Seasonal high water table Erosion hazard
ArB	Alvira and Ravenna very stony silt loams	131.64	Stoniness Slow permeability Seasonal high water table
At	Atkins silt loam	55.84	Flood hazard Seasonal high water table
Bt	Brinkerton and Frenchtown very stony silt loams	35.80	Stoniness Slow permeability Seasonal high water table
CdB	Canfield gravelly silt loam	18.99	Erosion hazard Restricted permeability Seasonal high water table
FeA	Frenchtown silt loam	270.27	Restricted permeability Seasonal high water table
FeB	Frenchtown silt loam	31.59	Restricted permeability High water table
НаА	Hanover silt loam	27.17	Restricted permeability Seasonal high water table
НаВ	Hanover silt loam	344.86	Erosion hazard Restricted permeability Seasonal high water table
HaC	Hanover silt loam	92.59	Erosion hazard Restricted permeability Seasonal high water table
HdB	Hanover very stony silt loam	216.49	Stoniness Restricted permeability Seasonal high water table
HdD	Hanover very stony silt loam	1101.64	Stoniness Restricted permeability Slope Seasonal high water table
HdE	Hanover very stony silt loam	10.77	Stoniness Steep slopes
HIB	Hazleton very stony loam	2.94	Stoniness
HnF	Hazleton and Gilpin very stony soils	117.20	Stoniness Steep slopes
Ph	Philo silt loam	72.59	Flooding Seasonal high water table
Ро	Pope loam	17.83	Flooding hazard
RaA	Ravenna silt loam	33.29	Restricted permeability Seasonal high water table
Sm	Strip Mines	429.94	
W	Water	8.05	

Blue shaded rows indicate major components of Hydric Soils

Wetlands

Wetlands are defined by three criteria: the presence of hydric soils, a dominance of hydrophytic vegetation (plants with adaptations for surviving in seasonally wet growing conditions), and wetland hydrology. Wetlands are important for groundwater recharge, flood prevention, and wildlife habitat. Williams Run Watershed has 8.11 acres of wetlands (Table 4) identified on the National Wetlands Inventory (NWI) maps produced by the U.S. Fish and Wildlife Service. Although these identified wetlands are accurately depicted on the maps, the NWI maps are created by interpretation of satellite imagery and therefore are not a complete inventory of all wetlands. Since hydric soil must be present for a wetland, it can be assumed that the potential for at least an additional 349 acres of wetlands exist within the watershed.

In addition, there are man-made wetlands near Woods Corners that were created to treat abandoned mine drainage. The wetlands on the east side of Hells Kitchen Road have been drained while the wetland on the west side of Hells Kitchen Road is still in existence.

Table 4. Wetland Acreage and Description Based on National Wetlands Inventory Codes

National Wetlands Inventory Code	Acres Within Williams Run Watershed	Description				
PUBZ	6.41	Palustrine, Unconsolidated bottom, Intermittently exposed/permanent				
PFO1/SS1Y	0.30	Palustrine, Forested, Broad-leaved deciduous/Scrub-scrub, Broad-leaved deciduous, Saturated/semipermanent/seasonal				
PSS1Y	1.40	Palustrine, Scrub-scrub, Broad- leaved deciduous, Saturated/semipermanent/seasonal				

Biology

Vegetation

Williams Run Watershed lies in a temperate forest region (Molles, Jr. 1999) where one can find various tree species such as maples, oaks, cherries, and eastern hemlocks. In addition to the canopy level, various types of shrubs and herbaceous vegetation can be found (see Photo 1).

The mined lands generally contain pioneer species, such as bigtooth aspen (*Populus grandidentata*) and red pine (*Pinus resinosa*)




Photo 1. Fiddleheads, Indian pipes, and violets are just a few examples of the various herbaceous vegetation that can be found in Williams Run Watershed.

Wildlife

Numerous species of small mammals, songbirds, fish, waterfowl, and game birds, such as ruffed grouse (*Bonasa umbellus*) reside in the watershed. In addition, larger mammals such as fisher (Martes pennanti), mink (*Mustela vison*), porcupine (*Erethizon dorsatum*), coyote (*Canis latrans*), white-tailed deer (*Odocoileus virginianus*) (see Photo 2), and black bear (*Euarctos americanus*) can be found within the watershed boundaries.

A recent sighting of 13 timber rattlesnakes (*Crotalus horridus*) in the summer of 2007 by the Pennsylvania Game Commission is an exciting and noteworthy find due to the current decline in their population. These rattlesnakes are listed as a candidate species in Pennsylvania, meaning that they may reach the threatened or endangered status.



Photo 2. White-tailed deer fawn seeking refuge near the confluence of Williams Run & South Sandy Creek.

Species of Special Concern

Results from DCNR's Pennsylvania Natural Diversity Index (PNDI) indicated no species of special concern within the Williams Run Watershed. However, results from PFBC and DCNR have shown that species of special concern are found within the South Sandy Creek Watershed (see Table 5 below).

Table 5. Species of Special Concern Found Within South Sandy Creek Watershed

Common Name	Scientific Name	Status
Eastern Massasauga	Sistrurus catenatus	PA Endangered
	catenatus	_
Spotted darter	Etheostoma maculatum	PA Threatened
Ohio lamprey	Ichthyomyzon bdelloim	PA Candidate
Longhead darter	Percina Macrocephela	PA Threatened
Small Wood Flower	Helianthus microcephalus	PA Tentatively
Siliali Wood Flower	nelianinus microcephaius	Undetermined

Land Use

With 1,615 acres of Williams Run Watershed located in SGL #39, the majority (76.8%) of the watershed is forested, open land used for wildlife habitat and recreation (see Map 2). Agriculture is present in the watershed and accounts for 12.6% of the land use. Abandoned mine lands accounts for 11.6% and are largely found at Woods Corners and along Allen Road.

The major industries for Venango County are manufacturing with 3,865 paid employees and health care/social assistance with 3,215 paid employees. (Please note that mining, utilities, and construction data is not published by counties.)

Climate

Located in a humid, continental type climate, Venango County has an average summer temperature of 68°F and an average winter temperature of 26°F. The average precipitation for the area is 42 inches annually.

<u>Demographics & Population Centers</u>

By using the 2000 United States Census Data, the following statistics have been noted in Table 6.

Location	2000 Population	Square Miles	Population Density Per Square Mile		
Pennsylvania	12,281,054	44,816.61	274.0		
Venango County	57,656	675	85.3		
Irwin Township	1309	30.2	43.4		
Mineral Township	533	22.5	23.7		
Victory Township	408	19.9	20.5		

Table 6. Demographics

Currently, there are no population centers in existence within Williams Run Watershed. The small village of Pearl is located near the intersection of Slatertown Road and Old Route 8.

Existing & Potential Uses of Watershed

With 40% of the land being classified as public lands, recreational activities are nearly endless. SGL #39 provides excellent hunting and fishing opportunities, along with hiking, horseback riding, cross-country skiing, bird watching, and other wildlife observing.

However, it is the potential that this watershed has that keeps SSCWA and its partners pushing forward. In September 2005, a fisheries survey of Williams Run Watershed by the Pennsylvania Fish and Boat Commission (PFBC), found wild brook trout (Salvelinus fontinalis) in a tributary to Williams Run. By restoring Williams Run Watershed, the wild brook trout will be able to expand their range throughout the watershed and ultimately form one large, genetically diverse

population within the South Sandy Creek Watershed instead of several isolated populations scattered throughout (see Map 3).

In addition, other wildlife species, the community, and area visitors would benefit from a cleaner watershed.

<u>Unique and/or Outstanding Features</u>

- Remoteness As stated earlier, SGL #39 provide 1,615 acres of remote wilderness open to the public.
- Sound Land Management Those same 1,615 acres are under the management of the Pennsylvania Game Commission so they are being managed & protected as wildlife habitat.
- Impact In addition to improving the Williams Run Watershed with remediation efforts, a significant improvement will also be made in the South Sandy Creek Watershed (SSCW) because Williams Run is a major polluter of SSCW.
- Native Wild Brook Trout –Tributary #51365 (locally known as the East Branch) to Williams Run is listed on the PFBC's Pennsylvania Stream Sections that Support Native Reproduction of Trout (revised 2007). The data collected in 2005 show native brook trout is the species that placed the tributary on the list.

Data & Recommendations

Water Sampling

Six points were sampled monthly in Williams Run Watershed over the course of the CHP grant. The points were already established by Jon Smoyer of BAMR and were part of his routine sampling for the area (see Map 4). The assessor (Jennifer Hedglin) partnered with Smoyer to adopt the sites for quarterly sampling and then to share all data collected by both parties. The samples collected by Hedglin were analyzed at Analytical Testing Services, Inc. of Franklin, PA.

Additional data was included on both the 6 sites sampled by Hedglin and on other sites in the watershed to try to get a complete picture.

The results from the water quality sampling confirm Williams Run Watershed is not achieving its designated use as a coldwater fishery. Low alkalinity and high metals are the main threats, which stem from pollution from abandoned mine drainage.

However, the headwaters of Williams Run (WRHW) are meeting the requirements for a coldwater fishery, so the degradation of this watershed begins below the headwaters.

A summary table is included on the next page of the averages of each sampling point. A complete data table for each sampling point is included in Appendix 1. Table 8 includes the location and description of each sampling point.

<u>Recommendations</u>: Continue following a water sampling schedule to collect data and keep a water quality database up-to-date. It may be beneficial to include Tributary #51365 (East Branch) in a routine sampling schedule to detect any decline in the water quality.

Conducting a visual assessment of both the stream and riparian zone would be beneficial to develop a greater understanding of what is affecting the watershed.

Table 7. Summary Table of Water Quality Data for Williams Run Watershed

Location	# of Samples	Source of Data	Flow (gpm) or SWL	pH (Lab)	Cond. (Lab)	Alk (Lab)	Acidity	Iron	Mn	Al	SO4	TSS	TDS	Hardness
			(inches)		uohms/cm	(mg/L)	(mg/L)	(mg/L)	(mg/L)	(mg/L)	(mg/L)	(mg/L)	(ppm)	(mg/L)
WRHW	9	BAMR	Х	6.9	0.00	44.56	-6.13	0.97	0.34	0.55	27.14	8.60	Х	х
WRR5	13	CHP, BAMR	Х	4.2	445.75	8.15	106.02	15.29	6.94	7.40	565.54	5.13	294.25	421.43
WRL7	16	CHP, BAMR	77.72	4.4	104.23	5.24	46.18	1.64	1.78	1.93	86.19	4.23	52.77	51.23
WR2	16	CHP, BAMR	83.93	4.0	241.33	3.65	48.71	2.70	3.25	1.85	217.48	4.54	159.10	152.07
WRR4	7	BAMR	Х	3.8	Х	0.54	54.46	1.537	3.24	3.80	168.31	3.1	Х	х
WRL6	1	BAMR	Х	5.9	Х	7.80	9.80	0.111	0.09	0.20	20.00	2.0	Х	х
WRR3	7	BAMR	Х	3.3	Х	0	133.03	6.94	8.12	10.71	597.50	4.29	Х	Х
WRR2	1	BAMR	Х	5.0	Х	6.80	12.20	0.05	0.24	0.45	20.00	12.00	Х	х
WRR1	1	BAMR	Х	4.0	Х	1.00	49.80	2.07	2.21	3.23	152.80	8.00	Х	х
WRL5	1	BAMR	Х	6.6	Х	11.40	24.20	0.16	0.06	0.20	20.00	4.00	Х	х
WRL4	1	BAMR	Х	6.7	Х	23	25.8	2.33	0.11	0.2	20	14	Х	х
WRL3	1	BAMR	Х	5.8	Х	7.80	8.80	0.06	0.03	0.20	20.00	6.00	Х	х
WRL2	1	BAMR	Х	6.4	Х	9.00	6.40	0.06	0.01	0.20	20.00	6.00	Х	х
WRL1	1	BAMR	Х	5.9	Х	7.60	7.60	0.02	0.06	0.20	20.00	4.00	Х	х
WR1	19	CHP, BAMR, TAG	Х	5.4	290.48	8.44	39.41	0.38	1.00	0.90	113.36	3.41	56.50	х
AARS	10	BAMR	Х	7.4	Х	117.36	-82.38	0.51	0.32	0.83	57.29	5.3	Х	Х
ARS	19	CHP, BAMR	Х	3.1	796.76	65.41	769.98	139.28	4.37	36.63	864.71	17.25	422.45	259.95
Woods	12	CHP, BAMR	Х	3.3	603.5	9.83	287.19	11.85	12.70	29.53	607.47	Х	398.00	388.7

Water Quality Criteria for a Coldwater Fishery:

pH = 6.0 to 9.0

Alkalinity = minimum of 20 mg/l, except where natural conditions are less

Iron = 1.5 mg/l as 30-day average

Manganese = maximum of 1.0 mg/l

Sulfate = maximum of 250 mg/l

Total Dissolved Solids (TDS) = 500 mg/l as monthly average; maximum of 750 mg/l

Sources of Data:

CHP = Coldwater Heritage Partnership (grant to fund sample analysis)

BAMR = Bureau of Abandoned Mine Reclamation

TAG = Technical Assistance Grant from PA DEP

Table 8. Location & Description of Water Sampling Points

Location	Туре	Latitude	Longitude	Description
WRHW	stream	41-15-02	079-58-14	Headwaters of Williams Run at Hells Kitchen Road
WRR5	discharge	41-15-15	079-57-53	W illiams R un 5 th tributary on R ight Discharge from Gadsby Pond
WRL7	stream	41-15-35	079-57-33	W illiams R un 7 th tributary on L eft
WR2	stream	41-15-37	079-57-36	Williams Run
WRR4	stream	41-15-41	079-57-37	W illiams R un 4 th tributary on R ight
WRL6	stream	41-15-45	079-57-36	W illiams R un 6 th tributary on L eft
WRR3	discharge	41-15-54	079-57-41	W illiams R un 3 rd tributary on R ight
WRR2	stream	41-16-15	079-57-31	W illiams R un 2 nd tributary on R ight
WRR1	stream	41-16-32	079-56-50	W illiams R un 1 st tributary on R ight
WRL5	stream	41-16-32	079-56-52	W illiams R un 5 th tributary on L eft
WRL4	discharge	41-16-34	079-56-46	W illiams R un 4 th tributary on L eft
WRL3	stream	41-16-59	079-56-49	W illiams R un 3 rd tributary on L eft
WRL2	stream	41-17-12	079-56-41	W illiams R un 2 nd tributary on L eft
WRL1	stream	41-17-17	079-56-41	W illiams R un 1 st tributary on L eft
WR1	stream	41-17-45	079-57-04	W illiams R un
AARS	stream	41-14-56	079-58-11	Above Allen Road Site
ARS	stream	41-14-56	079-59-04	Allen Road Site
Woods	discharge	41-15-55	079-58-10	Discharge to Chuck Woods' Upper Pond

Table 9. Summary Table of Major Impacts to Water Quality within Williams Run Watershed

Site	Major Impacts Affecting Water Quality	Cause	Recommendation
WRR5	Low pH & Alkalinity High iron, manganese, sulfate	Abandoned Mine Drainage (AMD)	Also known as the Gadsby pasture site. This is the discharge with the highest iron and second highest acidity loading in the Williams Run watershed with 22 pounds per day (PPD) and 137 ppd respectively. The source of AMD is not fully known. It is most likely pyretic spoil or buried coal refuse upgradient of the seep area. Exploratory drilling could help determine the source of the AMD as well as the source of the groundwater recharge generating the AMD. Land reclamation to remove of abate the source of the problem is recommended. The chemistry, flow variations and site constraints do not easily accomodate passive treatment of this discharge. The pond located upslope of the seep area, from which there is no visible discharge is suspected of being a constant source of recharge to the problem.
WRL7	Low pH & Alkalinity High iron, manganese	AMD	This discharge is the lowest ranked source of AMD pollution to Williams Run. The mild AMD chemistry originates in the abandoned surface mine pits on SGL. No. 39 and property owned by John Clark. Mr. Clark has already stated to BAMR his desire not to have the pit reclaimed. Water remediation in the pit without reclamation may be possible, but may also interfere with future reclamation of the physical hazard of the highwall and pit. Given that this discharge is the smallest in terms of AMD loading to the watershed, it is recommended that it should be the last to be addressed unless Mr. Clark consents to land reclamation at which time the highwall and AMD can be addressed in a single mine reclamation project.
WR2	Low pH & Alkalinity High iron, manganese	AMD	This is Williams Run at its midpoint. It is located downstream of ARS, WRR5 and WRL7. Reclamation or treatment of the AMD problems upstream should be addressed to restore this point in the stream.
WR1	Low pH & Alkalinity	AMD	This is Williams Run at the confluence with South Sandy Creek. As such it is located downstream of all AMD problems. Reclamation or treatment of the AMD problems upstream should be addressed to restore this stream.

ARS	Low pH High iron, manganese, sulfate	AMD	Known as the Allen Road Site. This is the 3 rd highest source of AMD loading to the watershed. It is located in the very headwaters. The source of the AMD is coal refuse and acidic spoil on abandoned mine lands parallel to Allen Road. Testing of the coal refuse shows it to be of little to no fuel value in terms of BTU and is highly pyretic. Removal of the acid forming materials would be the best reclamation option. However, removal may be cost prohibitive. Another possible reclamation option is to blend the acid forming materials with an alkaline product in order to both neutralize and encapsulate them. And prevent contact with air and water. This may still be a very costly venture, The contour of the site would have to be adjusted to accommodate the large volume of material needed to offset the volume of acid forming materials. These seeps are low in flow and as such give the site a moderate rank in terms of loading. The site does exhibit the worst AMD chemistry in the watershed. Passive treatment of this chemistry is not technically feasible for any sustainable period of time. Active chemical treatment of the seeps would result in sludge that must be handled. Land reclamation is clearly the best option to remedy this site.
Woods	Low pH & Alkalinity High iron, manganese, sulfate	AMD	This site is the source of the highest acidity loading (142ppd) and aluminum loading (15.ppd) in the Willaims Run watershed. The South Sandy Watershed Association currently has plans to convert the abandoned surface mine pond owned by Charles Woods into a passive treatment system. The group should move forward with the design and construction of the system. Long term operation and maintenance of the system should be considered prior to construction.

Macro-invertebrate Sampling

The Venango Chapter of the PaSEC partnered with SSCWA and agreed to do macro-invertebrate sampling at two of the sampling points. By using the PA DEP Citizens' Volunteer Monitoring Protocol, they concluded that WR1 (near mouth of Williams Run) and WR2 (~3.4 river miles upstream) are classified as "poor" water quality due to the lack of sensitive species being present. Their completed data sheets are included in Appendix 2.

<u>Recommendations</u>: Continue monitoring macro-invertebrate populations in Williams Run Watershed.

Fish Sampling

PFBC sampled the main branch of Williams Run at several locations using electro-fishing gear (see Photo 3). One point (river mile 1.62) was sampled in 1998 and again in 2005 to determine any changes (see Table 9). While there was a change, it was for the worse with 2 species of fish found in 1998 and then 0 in 2005.



Photo 3. PFBC & SSCWA sampling Unknown Tributary to Williams Run

However, the water quality of Tributary #51365 (East Branch) to Williams Run was stable due to the presence of wild brook trout in 1998 and in 2005 (see Photo 4 & Table 10), demonstrating that this watershed has the potential to house a healthy population of wild brook trout. By taking a look at the whole South Sandy watershed (see Map 3), one can see the various isolated populations of wild brook trout that could eventually become one large population.

<u>Recommendations</u>: Continue monitoring the brook trout populations in the Williams Run & South Sandy Creek Watersheds.



Photo 4. Wild brook trout sampled from Tributary #51365 (East Branch) to Williams Run.

Abandoned Mine Drainage (AMD) & Abandoned Mine Lands (AML)

The combination of these two issues is the primary threat to Williams Run Watershed. With 1,956 acres of AML in Venango County, nearly one quarter (~463 acres) of those are within the Williams Run Watershed. Various portions of the streams in this watershed are considered "dead" due to the impact that AMD has had on the streams (see Photo 5), consequently, Williams Run and 4 of its tributaries are listed as a Category 5: Impaired Streams Requiring TMDLs (PA DEP 2006). In addition, dangerous highwalls can be found in the watershed as well.

At the time of this assessment, several projects are getting started to help make the community safer by eliminating dangerous highwalls and alleviating some of the stress on the aquatic ecosystems. The projects include filling & sloping the highwalls along Hells Kitchen Road and directing the flow of AMD to an inclined limestone bed for treatment.

<u>Recommendations</u>: Continue working on remediation projects & educating the public about the significance of these projects to continue building local support.



Photo 5. Confluence of Unknown Tributary & Williams Run. Note the aluminum (silver or whitish color) in Williams Run.

Table 10. Fish Sampling Data on Williams Run

		Feb	February 23, 1982 Site 05		June 23, 1998	Jun	e 28, 2004	Sept. 12, 2005
					rm 1.62	rm 0.03		rm 1.62
Rhinichthys atratulus Salvelinus fontinalis	Blacknose Dace Brook Trout				✓			_
Salvelinus fontinalis	Brook Trout - hatchery							
Salmo trutta	Brown Trout							
Campostoma anomalum	Central Stoneroller							
Luxilus cornutus	Common Shiner						Ω	
Semotilus atromaculatus	Creek Chub		<u></u>		✓		CTE	<u> </u>
Etheostoma flabellare	Fantail Darter						Щ	∟ ∷
Etheostoma blennioides	Greensided Darter		OLL					└── ∃
Etheostoma nigrum	Johnny Darter						705 <u> </u>	<u> </u>
Rhinichthys cataractae	Longnose Dace						<u> </u>	-
Cottus bairdi	Mottled Sculpin		HSI:				<u>S</u>	<u> </u>
Hypentelium nigricans	Northern Hog Sucker		F					_ H_
Lepomis gibbosus	Pumpkinseed		2				8	
Clinostomus elongatus	Redside Dace							
Catostomus commersoni	White Sucker							

Total # of species 0 2 0 0

Table 11. Fish Sampling Data on Tributary #51365 (East Branch) to Williams Run At Latitude 41° 16' 32" Longitude 079° 56' 53"

		June 23, 1998	Sept. 12, 2005
		rm 0.00	rm 0.00
Rhinichthys atratulus	Blacknose Dace	✓	✓
Salvelinus fontinalis	Brook Trout	✓	✓
Salvelinus fontinalis	Brook Trout - hatchery		
Salmo trutta	Brown Trout		
Campostoma anomalum	Central Stoneroller		
Luxilus cornutus	Common Shiner		
Semotilus atromaculatus	Creek Chub	✓	✓
Etheostoma flabellare	Fantail Darter		
Etheostoma blennioides	Greensided Darter		
Lepomis cyanellus	Green Sunfish		✓
Etheostoma nigrum	Johnny Darter		
Rhinichthys cataractae	Longnose Dace		
Cottus bairdi	Mottled Sculpin	✓	✓
Hypentelium nigricans	Northern Hog Sucker		
Lepomis gibbosus	Pumpkinseed		
Clinostomus elongatus	Redside Dace		
Catostomus commersoni	White Sucker		√

Total # of species

/

6

Riparian Vegetation

The upper portions of Williams Run lack riparian vegetation in various spots. One example would be the stretch of stream that flows across a cow pasture along Hells Kitchen Road.

With the lower portions of Williams Run lying in SGLs, there is adequate riparian vegetation in existence.

Recommendations: Check into various grants (Partners for Fish and Wildlife Program, National Fish and Wildlife Foundation General Matching Grants, etc.) to help fund streambank fencing projects to keep livestock out of streams and to also plant native species. Educate the community on the importance of riparian vegetation and overall water quality.

Illegal Dumps

During surveys of the watershed, illegal dumps were not located within Williams Run Watershed. After consulting several other agencies that frequently work in the area, no illegal dumps were identified.

One issue that was identified was littering. On several occasions, a bag of trash was left along side the road.

<u>Recommendations</u>: To prevent illegal dumps from becoming a problem, set up neighborhood patrols, educate the community, and host another trash day where the community can get rid of large items responsibly.

Invasive Species

The presence of invasive species does not seem to be a primary threat currently in the watershed. It was not the purpose of this assessment to do a complete vegetative survey, however, Knotweed (*Polygonum* sp.) was located along Alan road.

<u>Recommendations</u>: While removal of the presently occurring invasive species may not be feasible, preventing them from moving onto another site is highly recommended. When the vegetation is disturbed on any remediation project, plant native species whenever possible. Also, educate the community on the importance of landscaping with native species.

Public Participation

The first public meeting was held on April 6, 2006 to announce the grant & also to get any public input on the project. The public meetings were advertised in local newspapers. The SSCWA Board reviewed the plan on September 6, 2007 and the second public meeting was held on October 4, 2007 at the Mineral Township building.

Conclusion

Williams Run Watershed provides a unique wilderness experience and has the potential to increase wildlife habitat and recreational activities for its visitors. Protecting and improving this watershed will also result in improved wildlife habitat in the South Sandy Creek Watershed.

References

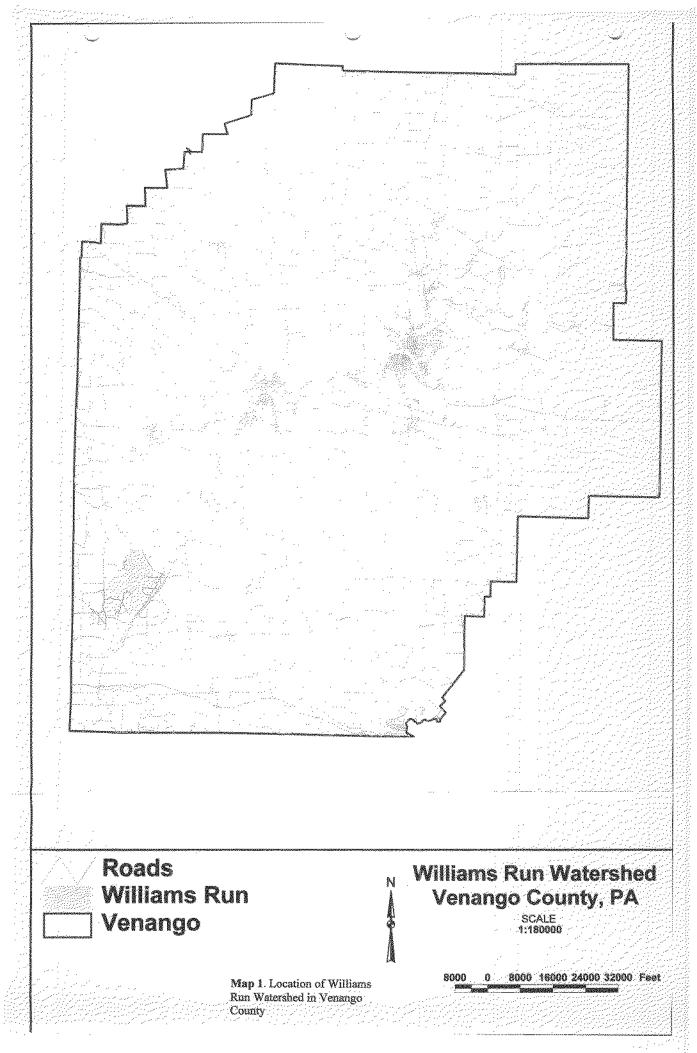
- Churchill, Norman J., Donald P Hipes, and Franklin S. Ackerman. 1975. Soil Survey of Venango County, Pennsylvania. United States Department of Agriculture Soil Conservation Service, Washington, D.C. 86 pp.
- Mackin Engineering. 1999. Final Preliminary Watershed Assessment: South Sandy Creek. Unpublished data.
- Molles Jr., Manuel C. 1999. *Ecology: Concepts and Applications*. McGraw-Hill Companies, Inc.
- Pennsylvania Abandoned Mine Lands Campaign. 2006. *Abandoned Mine Sites/Features by County*.
- Pennsylvania Code. 2005. Chapter 75 Endangered Species. Accessed September 28, 2007 from http://www.pacode.com/secure/data/058/chapter75/s75.3.html
- Pennsylvania Department of Environmental Protection. 2006. Pennsylvania Integrated Water Quality Monitoring and Assessment Report. Accessed August 31, 2007 from http://www.depweb.state.pa.us/watersupply/lib/watersupply/303d-06_l5s.pdf
- Pennsylvania Department of Environmental Protection Bureau of Abandoned Mine Reclamation. 2007-2004. Water Quality Data from South Sandy Creek Watershed. Unpublished data.
- Pennsylvania Fish and Boat Commission. 2005, 2004, 1998, 1982. Chemical and Biological Data, South Sandy Creek Watershed. Unpublished data.
- Pennsylvania Fish and Boat Commission. Revised 2007. Pennsylvania Stream Sections that Support Native Reproduction of Trout. Accessed August 16, 2007 from http://www.fish.state.pa.us/trout_repro.pdf
- Pennsylvania Department of Environmental Protection Technical Assistance Grant. 2001. *Williams Run TAG Final Report*. Unpublished data.
- Venango Chapter of Pennsylvania Senior Environmental Corps. 2006. Macro-invertebrate Data. Unpublished data.
- United States Census Bureau. 2000. Pennsylvania County. Population, Housing Units, Area, and Density: 2000. Accessed July 4, 2007 from http://factfinder.census.gov/servlet/GCTTable?_bm=y&-context=gct&ds_name=DEC_2000_SF1_U&mt_name=DEC_2000_SF1_U_GCTPH1_ST2&-CONTEXT=gct&-

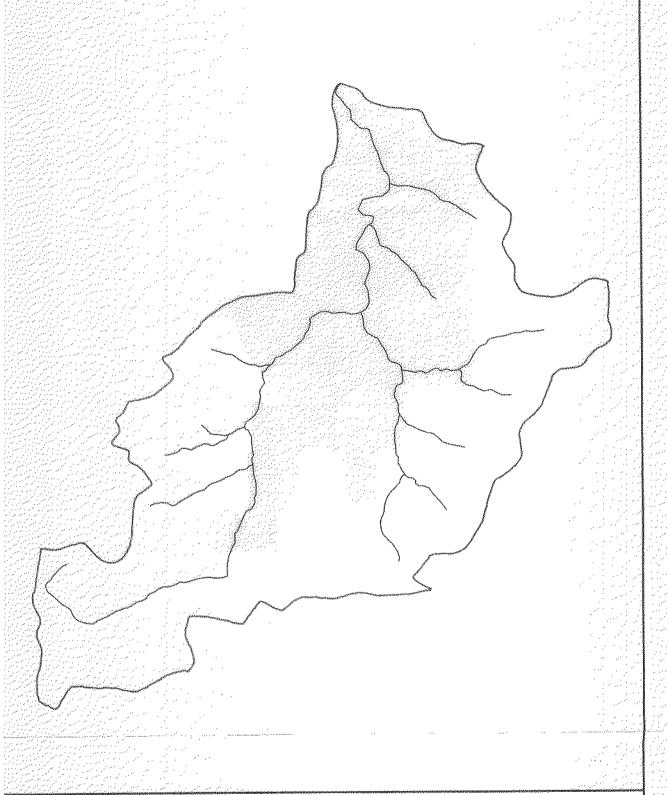
tree_id=4001&-redoLog=true&-geo_id=04000US42&-format=ST-2|ST-2S&-_lang=en

United States Census Bureau. 2000. Pennsylvania – Place and County Subdivision. Population, Housing Units, Area, and Density: 2000. Accessed July 4, 2007 from http://factfinder.census.gov/servlet/GCTTable?_bm=y&context=gct&-ds_name=DEC_2000_SF1_U&-CONTEXT=gct&-mt_name=DEC_2000_SF1_U_GCTPH1_ST2&-tree_id=4001&-redoLog=true&-_caller=geoselect&-geo_id=04000US42&-format=ST-7|ST-7S&-_lang=en

Cowardin et al. 1979. Wetlands and Deepwater Habitats Classification. Accessed August 17, 2007 from National Wetlands Inventory website at http://wetlandsfws.er.usgs.gov/NWI/webatx/atx.html

MAPS





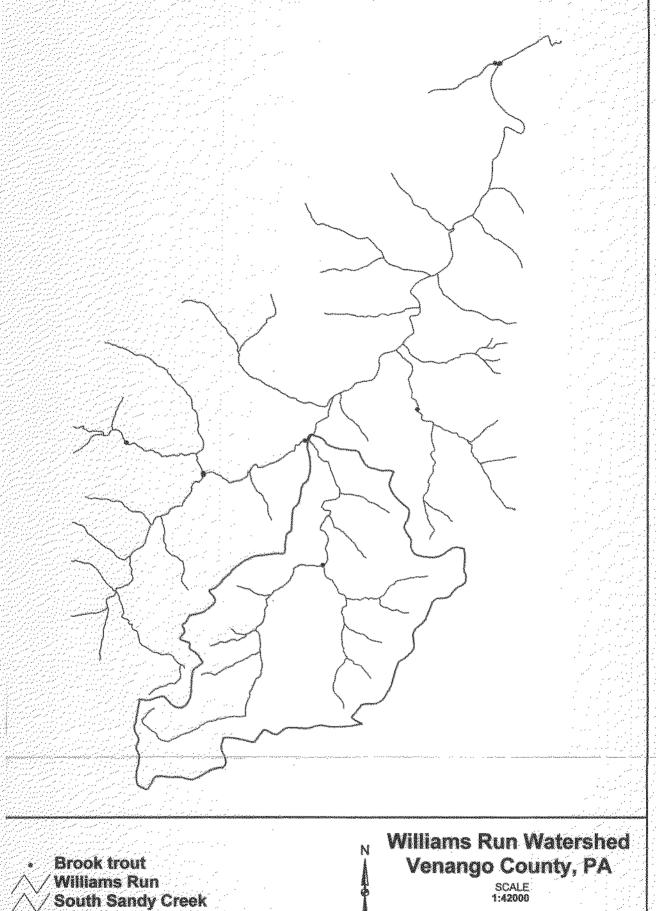
Williams Run
Williams Run Watershed
Gamelands

Map 2. Location of State Game Lands in Williams Run Watershed

Williams Run Watershed Venango County, PA


SCALE 1:24000

2000 0 2000 4000 Feet



Williams Run Watershed Map 3. Confirmed Location of Brook Trout in South Sandy Creek Watershed

8000 Feet



Water Quality sampling Points.:

/ Williams Run.

] Williams Run.

Map 4. Location of Water Sampling Points in Williams Run Watershed

Williams Run Watershed Venango County, PA

SCALE 1:36000

2000 0 2000 4000 Feet

Appendix 1 Water Sampling Data

Williams Run Watershed Williams Run Headwaters - along Heils Kitchen Road

Source Date	Date Station	Flow (gpm) or SWL	Page 8	bra	Cond. (Lab)	Temp.	Alk (Lab)	Acidity	lron	Mn	Αl	S04	TSS	TDS	Hardness	
	20100	en encountre	(inches)	(Field)	(Lab)	uohms/cm	۰Ĉ	(mg/L)	(mg/L)	(mg/L)	(mg/L)	(mg/L)	(mg/L)	(mg/L)	(ppm)	(mg/L)
BAMR	5/18/04	WRHW			7		-0	33.20	35.20	1.520	0.38	0.699	21.00	32.0	***************************************	
BAMR	7/7/04	WRHW			7		***************************************	40.80	9.80		0.05	emanos (cosycla	37.40	and the second		
BAMR	6/15/05	WRHW			6.9			62.00	-13.60	2.070	0.91	0.77		12.0		

BAMR = Bureau of Abandoned Mine Reclamation

CHP = Coldwater Heritage Partnership Grant

TAG = Technical Assistance Grant from DEP

Values in shaded cells indicate amounts less than that of the lowest defectable limit.

Williams Run Watershed Tributary to Williams Run - on Gadsby's property

Source	Date	Station	Flow (gpm) or SWL	hu l	рН	Cond. (Lab)	Temp.	Alk (Lab)	Acidity	Iron	Mn	Al	SC#	TSS	TDS	Hardness
	IL/OI BOX	CATAMBES 121	(inches)	(Field)	(Lab)	uohms/cm	°C	(mg/L)	(mg/L)	(mg/L)	(mg/L)	(mg/L)	(mg/L)	(mg/L)	(ppm)	(mg/L)
BAMR	8/19/05	WRR5	***************************************		4.5			16.40	50.00	9.50	6.90	2.36	823.80	12.0	***************************************	##Panz#00000/2690a/200##################################
BAMR	12/22/05	WRR5			4.8			11.40	100,00	20.50	7.74	7.19	722.10			
BAMR	3/20/06	WRR5	\$-,-,		4.4			7.80	88.00	16.40	6.71	7.39	587.20	<u> </u>		
BAMR	4/20/06	WRR5			4.6			9.60	84.40	15.10	6.60	6.41	646.30	6.0		
CHP	5/25/06	WRR5	**************************************		3.2	202		28.00	121.00	2.59	4,61	6.61	100.00		133.0	47
BAMR	6/15/06	WRR5			4.0			2.80	105.40	17.90	6.12	9.40	633.00			***************************************
BAMR	7/26/06	WRR5			4.0			1.60	108.60	17.80	5.82	7.82	630.90	4.0	Liouwea	
CHP	8/17/06	WRR5	-	<u> </u>	4.5	589		2.00	63.50	3.40	3.45	2.27	110.00		389.0	671.1
BAMR	9/15/06	WRR5	1	Postal control of the control of th	3.7			0.00	89.80	15.50	5.54	6.86	556,50	4.0		
BAMR	10/16/06	WRR5			4.4			9.40	113.00	20.60	6.57	9.61	647.20			
CHP	11/18/06	WRR5		·Pmooonoomoansaaren	4.1	435		5.00	207.00	19.60	10.15	9.76	550.00		287.0	339.7
BAMR	12/12/06	WRR5		<u> </u>	4.4	i i	Ţ	8.00	118.00	20.10	6.73	11.00	605.00	6.0		
T CHP	2/26/07	WRR5	alicenseum.	1	4.5	557		4.00	129.50	19.77	13.29	9.56	740.00		368.0	627.9

BAMR = Bureau of Abandoned Mine Reclamation

CHP = Coldwater Heritage Partnership Grant

TAG = Technical Assistance Grant from DEP

Values in shaded cells indicate amounts less than that of the lowest detectable limit.

Williams Run Watershed Tributary to Williams Run - on SGL #39

Source	Date	Station	Flow (gpm) or SWL	pn j	pН	Cond. (Lab)	Temp.	Alk (Lab)	Acidity	iron	Mn	AI	504	TSS	TDS	Hardness
	D 3	NOW COME IN THE TOP O S	(inches)	(Field)	(Lab)	uohms/cm	°C	(mg/L)	(mg/L)	(mg/L)	(mg/L)	(mg/L)	(mg/L)	(mg/L)	(ppm)	(mg/L)
BAMR	3/31/04	WRL7			4.5		1000120111301101000001000	6.40	58.60	0.675	1.55	3.16	77.00	6.0		economica de la composition della composition de
BAMR	8/19/05	WRL7			4.0		***************************************	2.40	45.20	3.800	2.75	2.98	120.20	4.0	4-01-00-00-11-00-00-00-00-00-00-00-00-00-	portrouverine books and constitution of the
BAMR	9/12/05	WRL7			4.0		PARTITION DE LA CONTRACTION DE	2.60	77.40	1.890	2.50	2.73	112.60	10.0		CONTRACTOR
BAMR	11/9/05	WRL7	21.70		4.1			3.40	70.20	0.460	2.17	1.97	107.00			D. CHANAS LONDON CONTROL CONTR
BAMR	12/22/05	WRL7	27.50		4,4			6.20	64.80	0.895	2.10	2.35	90.70			
BAMR	1/24/05	WRL7	103.00		4.7			6,60	47.00	0.736	1.02	1.25	59.50			***************************************
BAMR	3/20/06	WRL7	110.00	***************************************	4,7	191310411041042000431	***************************************	6.80	31.40	0.823	0.95	1.33	71.70			enombouevanom/ane/aneronom
BAMR	4/20/06	WRL7	29.00		4.6	**************************************	***************************************	7.40	59.00	1.550	1.66	1.80	93.60	8.0	**************************************	**************************************
CHP	5/25/08	WRL7			4.35	98.8		2.00	45.50	0.640	1.45	1.55	70.00		15.3	61.1
BAMR	6/15/06	WRL7	15.00		4.3			4.80	21.20	2,330	1.89	2.26	85.70			опполнования от «начания от «начания »
BAMR	7/26/06	WRL7	84.00		4.4			5.60	13.80	1.600	1.00	0.73	66,70		\$0~~~~~~~~~~~~~~~~~~~~~~~~~~~~~~~~~~~~	***************************************
CHP	8/17/06	WRL7			4.48	133		2.00	63.50	3.400	3.45	2.27	110.00		89.6	92.6
BAMR	9/15/06	WRL7	243.00		4.7			7.60	16.60	1.560	1.27		90.70		B	·····
BAMR	10/16/06	WRL7	72.00		4.6	2017330W30AZVZ0UZW3HK3K0HK	[[8.40	19.20	2.210	1.50	2.43	79.20	Bellations (Constitution)	***************************************	(мпольововооновономом)
CHP	11/18/06	WRL7			4.22	80.9		3.00	66.00	1.330	1.75	1.59	70.00	pommonous contract	53.4	Ô
BAMR	12/12/06	WRL7	72.00		4.9			8.60	39.40	2,310	1.45	2.02	74.50			***************************************

BAMR = Bureau of Abandoned Mine Reclamation

CHP = Coldwater Heritage Partnership Grant

TAG = Technical Assistance Grant from DEP

Values in shaded cells indicate amounts less than that of the lowest detectable limit.

Williams Run Watershed Williams Run - on SGL #39

20 mm	Date	Station	Flow (gpm) or SWL	(pr	рН	Cond. (Lab)	Temp.	Alk (Lab)	Acidity	Iron	Mn	Ai	SO4	TSS	TDS	Hardness
			(inches)	(Field)	(Lab)	uohms/cm	°C	(mg/L)	(mg/L)	(mg/L)	(mg/L)	(mg/L)	(mg/L)	(mg/L)	(ppm)	(mg/L)
BAMR	6/15/05	WR2	83.93		3.6			0.00	49.80	2.840	3.97	2.27	286.40		frankadzensmika	
BAMR	7/20/05	WR2			3.6		***************************************	0.00	56.00	2.290	3,60	0.89	280.20		·	PERTOTO DANCON MANAGEMENT
BAMR	8/19/05	WR2			3.6			0.00	47.80	3.060	5.28	1.21	272.60	4.0	 	
BAMR	9/12/05	WR2			3.7			0.00	70.00	2.230	4.34	1.13	297.30	14.0	***************************************	**************
BAMR	12/22/05	WR2			4.5			7.00	50.40	7.280	3.62	1.73	222.70	derection of the same	<u> </u>	***************************************
BAMR	1/24/06	WR2			4.6			6.20	46.00	2.870	1.36	1.30	119.80	6.0	**************	NOON TO THE TOTAL PROPERTY OF THE PARTY OF T
BAMR	3/20/06	WR2			4.3		***************************************	5.20	36.60	3.930	2.22	. 2.09	171.40	4.0		**************************************
BAMR	4/20/06	WR2			4.0		nomenolii maaaaaaaaaaaaaaaaaaaaaaaaaaaaaaaaaaa	1,40	38.00	2.120	3.02	1.61	234.00	6.0	***************************************	***************************************
CHP	5/25/06	WR2			3.9	229	***************************************	5.00	70.50	1.450	3.38	2.31	175.00	*************************************	151.0	174.60
BAMR	6/5/06	WR2	No.		3.7		TOTO TATO COOL / 2000	00,0	44.40	1.700	3.94	3.68	337.20	door		CC3
BAMR	7/26/06	WR2			4.1			3.00	21.60	1.390	2.08	1.09	169.20	OTHER PERMIT		
CHP	8/17/08	WR2			3.5	358		13.00	77.50	0.720	6.11	2.36	315.00		236.0	277.70
BAMR	9/15/06	WR2			4.4			6.80	20.40	2.510	1.28	1.48	61.30	İ	**************************************	
BAMR	10/16/06	WR2			4.0			2.20	33.80	2.930	3.14	2.61	239.20	***************************************	-	~~~~~~~~~~~~~~~~~~~~~~~~~~~~~~~~~~~~~
CHP	11/18/06	WR2			4.6	137	Arrowanovanovanova	1.00	70.00	2.090	2.15	1.24	130.00		90.3	3.90
BAMR	12/12/06	WR2			4.6			7.60	46.60	3.750	2.58	2.63	168.40	4.0	***************************************	

BAMR = Bureau of Abandoned Mine Reclamation

CHP = Coldwater Heritage Partnership Grant

TAG = Technical Assistance Grant from DEP

Values in shaded cells indicate amounts less than that of the lowest detectable limit.

Source	Date	Station	Flow (gpm) or SWL	2314	pН	Cond. (Lab)	Temp.	Alk (Lab)	Acidity	Iron	Mn	AI	804	TSS	TDS	Hardness
		400 13 00 4 10 F 10 F V K	(inches)	(Field)	(Lab)	uohms/cm	°C	(mg/L)	(mg/L)	(mg/L)	(mg/L)	(mg/L)	(mg/L)	(mg/L)	(ppm)	(mg/L)
BAMR	3/24/04	WRR4			4			1.40	52.20	1.070	1.94	2.99	84.10	4.0	eranyasimanniahis	
BAMR	7/7/04	WRR4			3.5			0.00	69.60	2.420	4.97	5.52	313.90	·	() 	PARAGONELIZADITA POR PARAGONIA PARAG
BAMR	12/22/05	WRR4			3.8		•	0.00	49.20	1.280	3.06	2.96	151.70		***************************************	
BAMR	4/20/06	WRR4	1		3.8			0.00	70.00	0.781	3.16	3.58	150.70	***************************************	poszosom winner	
BAMR	6/15/06	WRR4			3.6		***************************************	0.00	56.20	0.979	4.27	5.44	258.70	CONTRACTOR SALES		\$
BAMR	10/16/08	WRR4			3.7		***************************************	0.00	46.20	2.450	3.01	3.29	140.20	ritin aartarranga seaga	#=====================================	
BAMR	12/12/08	WRR4	77110111172033333333		4.0		MIA2000000000000000000000000000000000000	2.40	37.80	1.780	2.30	2.81	78.90	***************************************	\$	***************************************

BAMR = Bureau of Abandoned Mine Reclamation CHP = Coldwater Heritage Partnership Grant TAG = Technical Assistance Grant from DEP

Source	Date	Station	Flow (gpm) or SWL	Hq	pri	Cond. (Lab)	Temp.	Alk (Lab)	Acidity	Iron	Mn	Al	504	TSS	TDS	Hardness
		the code at the s	(inches)	(Field)	(Lab)	uohms/cm	°C	(mg/L)	(mg/L)	(mg/L)	(mg/L)	(mg/L)	(mg/L)	(mg/L)	(ppm)	(mg/L)
BAMR	3/24/04	WRL6			5.9			7.80	9.80	0.111	0.09					

BAMR = Bureau of Abandoned Mine Reclamation CHP = Coldwater Heritage Partnership Grant TAG = Technical Assistance Grant from DEP

Source	Date	Station	Flow (gpm) or SWL	Fair 1	pH	Cond. (Lab)	Temp.	Alk (Lab)	Acidity	Iron	Wn	AI	SO4	TSS	TDS	Hardness
***************************************	******	our paret ma our s c	(inches)	(Field)	(i.ab)	uohms/cm	°C	(mg/L)	(mg/L)	(mg/L)	(mg/L)	(mg/L)	(mg/L)	(mg/L)	(ppm)	(mg/L)
BAMR	3/24/04	WRR3			3.4			0.00	141.20	9.930	7.33	12.30	543.70	THE RESERVE THE PARTY OF THE PA	eora general e con a	manachana Kanaphanan
BAMR	7/7/04	WRR3			3.1			0.00	164.60	5.180	9.75	12.80	782.10		**	
BAMR	12/22/05	WRR3			3.8			0.00	73.40	4.430	7.38	6.28	543.40	MANUAL PROPERTY OF THE PARTY OF		
BAMR	4/20/06	WRR3			3.3		***************************************	0.00	126.00	5.450	8.36	10.00	538.00	10.0	***************************************	******************************
BAMR	6/15/06	WRR3		AMADA BARAN B	3.1			0.00	161.40	6.150	8.45	12.40	727.70		***************************************	
BAMR	10/16/06	WRR3		***************************************	3.2	The state of the s	padamanamasinjaran kirik	0.00	143.20	8.890	8.06	11.00	542.00	3.0	***************************************	***
BAMR	12/12/06	WRR3			3.4	***************************************		0.00	121.40	8.530	7.51	10.20	505.60	4.0	THEORIGON WASHING	************************

BAMR = Bureau of Abandoned Mine Reclamation

CHP = Coldwater Heritage Partnership Grant

TAG = Technical Assistance Grant from DEP

Source	Date	Station	Flow (gpm) or SWL	рH	рH	Cond. (Lab)		Alk (Lab)	Acidity	lron	Wn	Al	SO4	TSS	TDS	Hardness
		100 100 100 100 100 100 100 100 100 100	(inches)	(Field)	(Lab)	uohms/cm	°C	(mg/L)	(mg/L)	(mg/L)	(mg/L)	(mg/L)	(mg/L)	(mg/L)	(ppm)	(mg/L)
BAMR	3/24/04	WRR2			5			6.80	12.20	0.046	0.24	0.45		12.0		teranosetrarosistima cincumo d

BAMR = Bureau of Abandoned Mine Reclamation CHP = Coldwater Heritage Partnership Grant TAG = Technical Assistance Grant from DEP

Source Date	Station	Flow (gpm) or SWL	pH	pH	Cond. (Lab)	Temp.	Alk (Lab)	Acidity	Iron	Mn	Al	SO4	TSS	TDS	Hardness
		(inches)	(Field)	(Lab)	uohms/cm	°C	(mg/L.)	(mg/L)	(mg/L)	(mg/L)	(mg/L)	(mg/L)	(mg/L)	(ppm)	(mg/L)
BAMR 3/24/0	WRR1			4.0			1.00	49.80	2.070	2.21	3,23	152.80	8.0	- Andrews	meraediematics.wifi.co

BAMR = Bureau of Abandoned Mine Reclamation CHP = Coldwater Heritage Partnership Grant TAG = Technical Assistance Grant from DEP

Source	Date	Station	Flow (gpm) or SWL	pH	ρH	Cond. (Lab)	Temp.	Alk (Lab)	Acidity	Iron	Wn	Al	SO4	TSS	TDS	Hardness
	20.47.00	197 Blan ab Car 2 a	(inches)	(Field)	(Lab)	uohms/cm	°C	(mg/L)	(mg/L)	(mg/L)	(mg/L)	(mg/L)	(mg/L)	(mg/L)	(ppm)	(mg/L)
BAMR	3/24/04	WRL5			6.6			11.40	24.20	0.162	0.06			4.0	COXXXXXXXXXXXXXXXXXXXXXXXXXXXXXXXXXXXX	ACCOUNTED A STATE OF THE ACCOUNT.

BAMR = Bureau of Abandoned Mine Reclamation CHP = Coldwater Heritage Partnership Grant TAG = Technical Assistance Grant from DEP

Source	Date	Station	Flow (gpm) or SWL	Paul 1	рH	Cond. (Lab)	Temp.	Alk (Lab)	Acidity	Iron	Wn	Al	SO4	TSS	TDS	Hardness
			(inches)	(Field)	(Lab)	uohms/cm	°C	(mg/L)	(mg/L)	(mg/L)	(mg/L)	(mg/L)	(mg/L)	(mg/L)	(ppm)	(mg/L)
BAMR	3/24/04	WRL4			6.7		10000	23.00	25.80	2.330	0.11			14.0	roodinasiama fam	recoremon-record

BAMR = Bureau of Abandoned Mine Reclamation CHP = Coldwater Heritage Partnership Grant TAG = Technical Assistance Grant from DEP

Source	Date	Station	Flow (gpm) or SWL	pri p	рН	Cond. (Lab)	Temp.	Alk (Lab)	Acidity	Iron	Mir	Al	SO4	TSS	TDS	Hardness
			(inches)	(Field)	(Lab)	uohms/cm	°C	(mg/L)	(mg/L)	(mg/L)	(mg/L)	(mg/L)	(mg/L)	(mg/L)	(ppm)	(mg/L)
BAMR	3/24/04	WRL3			5.8			7.80	8.80	0.064	0.03			6.0	transition source.	no-sodensalimmic

BAMR = Bureau of Abandoned Mine Reclamation CHP = Coldwater Heritage Partnership Grant TAG = Technical Assistance Grant from DEP

Source	Data	Station	Flow (gpm) or SWL	F9X.0	pH	Cond. (Lab)	Temp.	Alk (Lab)	Acidity	Iron	Wn	Al	SO4	TSS	TDS	Hardness
			(inches)	(Field)	(Lab)	uohms/cm	°C	(mg/L)	(mg/L)	(mg/L)	(mg/L)	(mg/L)	(mg/L)	(mg/L)	(ppm)	(mg/L)
BAMR	3/24/04	WRL2			6.4			9.00	6.40	0.056			Yana kumaa Miranya fara	6.0	porobleators apadem	March Market Street, S

BAMR = Bureau of Abandoned Mine Reclamation CHP = Coldwater Heritage Partnership Grant TAG = Technical Assistance Grant from DEP

Source	Date	Station	Flow (gpm) or SWL	236.8	рĦ	Cond. (Lab)	Temp.	Alk (Lab)	Acidity	Iron	Wn	AI	S04	TSS	TDS	Hardness
	427 424 COAT	SEP GOOD ON THE I	(înches)	(Field)	(Lab)	uohms/cm	°C	(mg/L)	(mg/L.)	(mg/L)	(mg/L)	(mg/L)	(mg/L)	(mg/L)	(ppm)	(mg/L)
BAMR	3/24/04	WRL1			6,4			9.00	6.40	0.056				6.0		THE PERSON NAMED AND ADDRESS OF THE PERSON NAMED AND ADDRESS O

BAMR = Bureau of Abandoned Mine Reclamation CHP = Coldwater Heritage Partnership Grant TAG = Technical Assistance Grant from DEP

Williams Run Watershed WR 1 - Near mouth of Williams Run

Source	Date	Station	Flow (gpm) or SWL	yn	рН	Cond. (Lab)	Temp.	Alk (Lab)	Acidity	Iron	Mr	AI	504	TSS	TDS	Hardness
# # # # # # # # # # # # # # # # # # #	wave	AN MON AL PAR S	(inches)	(Field)	(Lab)	uohms/cm	°C	(mg/L)	(mg/L)	(mg/L)	(mg/L)	(mg/L)	(mg/L)	(mg/L)	(mqq)	(mg/L)
TAG	10/22/01	WR01		7	6.8	354	***************************************	14	0	0.2	0.1	0.1	220	The second second	// / / / / / / / / / / / / / / / / / /	ens estella esta de la comunicación de la comunicac
TAG	11/10/01	WR01		7.5	7.1	514		15	0	0.2	0.2	0	242	3	NOOWN TOO WHITE	**************************************
TAG	12/15/01	WR01		6.6	6.2	362		8	0	0.3	0.7	0.3	160	1		
7	1/19/02	WR01	6"	5.4	6.86	332	-0.2	12.97	N.D.	0.62	0.45	0.4	152.3	4		
BAMR	3/24/04	WR1	on the second		4.7			6.80	47.00	0.727	1.05	1.55	80.60			
BAMR	5/18/04	WR1			4.1			3.80	80.60	1.050	2.57	2.78	170.30	6.0		***************************************
BAMR	7/7/04	WR1			4.8			10.60	43.80		1.84	1.54	139.60			***************************************
BAMR	6/15/05	WR1	230.50		4.8			7.60	33.80		1.49	0.98	114.70			
BAMR	12/22/05	WR1			5.7			8.40	49.40		0.80		100.00			
BAMR	1/24/06	WR1			5.2			7.20	44.00	0.332	0.62	0.65	58.50	6.0	2220	20111011111111111111111111111111111111
BAMR	3/20/06	WR1			4.9			7.40	27.20	0.430	0.95	1.00	65.60			***************************************
BAMR	4/20/06	WR1			5.0			7,40	28.00		1.00	0.76	79.90	8.0	 	*****
CHP	5/25/06	WR1		2,000	5.9	95.2		8.00	59.00	0.190	0.71	0.29	52.00	***************************************		***************************************
BAMR	6/15/06	WR1			4.7	Table 1		7.00	13.60		1.46	1,74	149.00		*************	\$ \\\\\\\\\\\\\\\\\\\\\\\\\\\\\\\\\\\\
BAMR	7/26/06	WR1			5.2	Ī	-1	7.60	6.40		0.83		64.10			
BAMR	9/15/06	WR1			5.8			10.60	7.00	0.409	0.56		44.70			(U1010101010
BAMR	10/16/06	WR1		100000100000000000000000000000000000000	4.9			9.40	13,20		1.38	1.41	103.70			
CHP	11/18/06	WR1	Acut-01-01-01-01-01-01-01-01-01-01-01-01-01-		4.5	85.7		1.00	83.50	0.220	0.96	0.59	60.00	Barrane respectively a fill	56.5	0
BAMR	12/12/06	WR1			4.7			7.60	64.60	0.488	1.35	1.62	96.80			

BAMR = Bureau of Abandoned Mine Reclamation

CHP = Coldwater Heritage Partnership Grant

TAG = Technical Assistance Grant from DEP

Williams Run Watershed Discharge to Williams Run - along Alan Road

Source	Date	Station	Flow (gpm) or SWL	pr	pH	Cond. (Lab)	Temp.	Alk (Lab)	Acidity	iron	Mn	Al	SO4	TSS	TDS	Hardness
200 AP. 1743 I 649 OC.		Par Hook die die a.	(inches)	(Field)	(Lab)	uohms/cm	°C	(mg/L)	(mg/L)	(mg/L)	(mg/L)	(mg/L)	(mg/L)	(mg/L)	(ppm)	(mg/L)
BAMR	5/18/04	AARS			7.4			128.2	-94.8	0.797	0.37	0.44	70.6	14.0		
BAMR	7/7/04	AARS			7.6			101.6	-61.4				31.2			***************************************
BAMR	6/15/05	AARS		2.00	7.5	\$	PWW.VA92:************************************	154.60	-101.20	0.635	0.88		40.10			
BAMR	7/20/05	AARS		2.00	7.7			149.00	-113.60		0.62		60.00		***************************************	
BAMR	12/22/05	AARS	***************************************	5.00	7.0	1		72.60	-26.80	0.471	0.37	2.09	84.80	6.0		
BANR	1/24/06	AARS		5.00	7.3		***************************************	83.20	-37.40	0.651	0.15	1.07	59.50	6.0	caratura	***************************************
BAMR	3/20/06	AARS		***************************************	6.8	**************************************		86.60	-61.00	0.454	0.21	1.74	86.40	8.0	 	
BAMR	4/20/06	AARS	***************************************	dorest and the second	7.7		· · · · · · · · · · · · · · · · · · ·	131.00	-90.80		0.09		65.70	4.0	}	\$1xxxxxxxxxxxxxxxxxxxx
BAMR	6/15/06	AARS		4	7.2		housementalementement	131.60	-120.20	0.871	0.30	Andrews (Newson)	48.30		- - 	***************************************
BAMR	9/15/06	AARS	**************	STATISTICAL CONTRACTOR	7.6			135.20	-116.80		0.15	Brassoteeningeenill E E	26.30		•	

BAMR = Bureau of Abandoned Mine Reclamation

CHP = Coldwater Heritage Partnership Grant

TAG = Technical Assistance Grant from DEP

Williams Run Watershed Discharge to Williams Run - along Alan Road

Source	Date	Station	Flow (gpm) or SWL	hu	рH	Cond. (Lab)	Temp.	Alk (Lab)	Acidity	Iron	Mn	Al	S04	TSS	TDS	Hardness
			(inches)	(Field)	(Lab)	uohms/cm	°C	(mg/L)	(mg/L)	(mg/L)	(mg/L)-	(mg/L)	(mg/L)	(mg/L)	(ppm)	(mg/L)
BAMR	3/31/04	ARS			3.6			0.00	186.4	77.600	1.13	11.0	289.5	50.0		
BAMR	5/18/04	ARS			3.0			0.00	172.6	14,100	3.72	11.0	193.1	12.0		***************************************
BAMR	7/7/04	ARS			2.5			0.00	632.2	61.200	4.92	39.6	840.2			***************************************
BAMR	6/15/05	ARS	5.00		2.6	3		0.00	645.00	63.900	6.85	34.30	1024.60	4.0	\$ ~~~~~	***************************************
BAMR	7/20/05	ARS			2.6		***************************************	0.00	499.20	49.400	5.76	30.00	719.70		**************************************	**************************************
BAMR	11/9/05	ARS			2.9		THE PROPERTY OF THE PROPERTY O	0.00	352.00	67.100	1.99	14.70	494.30	· · · · · · · · · · · · · · · · · · ·	***************************************	***************************************
BAMR	12/22/05	ARS			2.9			0.00	579.20	156.000	4.13	31.20	734.00	-		
BAMR	1/24/06	ARS			3.0			0.00	470.00	142.000	1.45	20.70	583.10	***************************************	}	rotototoro-determinanamento
BAMR	3/20/06	ARS			2.6		ATOM DANSON THE COMMUNICATION	0.00	1310.00	300.000	4.33	53.20	1.36	***************************************		92 48**********
BAMR	4/20/06	ARS			2.7			0.00	972.80	214.000	5.41	44.90	1090.30	E .		**************************************
CHP	5/25/06	ARS			2.4	1.49	**************************************	436.00	1853.00	205.200	6.72	46.88	2050.00	\$*************************************	9.8	
BAMR	6/15/06	ARS			2.4			0.00	2425.80	300.000	8.83	106.00	1677.40	откустонономинисто	\$	
BAMR	7/26/06	ARS			2.7		mm+xxxxxxxxx	0.00	872.00	188.000	4.22	35.10	1152.10		1-011111111111111111	озсоманичного града до до
CHP	8/17/06	ARS		No Co-Cla	2.4	1.55		775.00	2526.00	502.300	15.71	165.02	3875.00	New York Control of the Control of t	1030.0	***************************************
BAMR	9/15/06	ARS			3.5		TOTOVANIAMISCANSCIOO	0.00	92.00	38.800	0.83	5.58	218.00	***************************************	***************************************	
BAMR	10/16/06	ARS			2.9		-100/0000000000000000000000000000000000	0.00	560.20	146.000	3.87	29.00	789.30			***************************************
CHP	11/18/06	ARS	1		3.8	2479		9.00	262.00	51.850	1.10	8.02	300.00	************	184.0	***************************************
BAMR	12/12/06	ARS	***************************************		4.2			5.80	158.20	56,400	1.40	9.82	257.60		**************************************	······································
CHP	2/26/07	ARS			6.0	705		17.00	61.00	12.460	0.62	0.00	140.00	***************************************	466.0	

BAMR = Bureau of Abandoned Mine Reclamation

CHP = Coldwater Heritage Partnership Grant

TAG = Technical Assistance Grant from DEP

Williams Run Watershed Discharge to Williams Run - Woods' Ponds

Source	Date	Station	Flow (gpm) or SWL (inches)	i san	На	Cond. (Lab)	Temp.	Alk (Lab)	Acidity	Iron	Mn	AI	SO4	TSS	TDS	Hardness
				(Field)	(Lab)	uohms/cm	°C	(mg/L)	(mg/L)	(mg/L)	(mg/L)	(mg/L)	(mg/L)	(mg/L)	(ppm)	(mg/L)
BAMR	1/24/06	Woods			3.4			0.00	235.40	9.870	10.00	28.70	618.30	V2004V4V4V4		
BAMR	3/20/06	Woods			3.3			0.00	226.40	8.520	10.00	28.30	565.00			
BAMR	4/20/06	Woods	***************************************		3.3			0.00	243.80	6.940	10.10	27.90	604.30			
CHP	5/25/06	Woods	1		3.5	625		17.00	398.00	21.110	26.63	35.59	625.00		412.0	
BAMR	6/15/06	Woods			3.3			0.00	246.00	10.100	9.17	30.40	295.50			
BAMR	7/26/06	Woods			3.4		3	0.00	279.40	14.000	9.82	29.90	656.60	action and a second		
CHP	8/17/06	Woods	-		3.4	632		22.00	431.00	31.070	20.14	35.12	960.00		416.0	1
BAMR	9/15/06	Woods			3.3			0.00	268.60	14.400	10.50	29.40	631.00			
BAMR	10/16/06	Woods			3.3	-		0.00	231.60	10,400	9.83	28.10	586.30			
CHP	11/18/06	Woods	A		3.0	591		55.00	398.00	2.280	12.88	26.09	550.00		390.0	Separating
BAMR	12/12/06	Woods	***************************************		3.2			0.00	215.60	5,470	9.14	24.80	487.60			
CHP	2/26/07	Woods			3.4	566		24.00	272.50	7.980	14.20	30.04	710.00		374.0	

BAMR = Bureau of Abandoned Mine Reclamation

CHP = Coldwater Heritage Partnership Grant

TAG = Technical Assistance Grant from DEP

Appendix 2

Macro-Invertebrate Data Sheets

Biosurvey Data Sheet (page 2)	Macro-invertebr	rate Survey	Rocky bottom stream		
Site name: Williams Run - Near Location: 41° 17' 45.3" 79 Monitor ID#s:iep1275 , efk64	° 57° 3.2″	Date:5/1	5/06		
Weather in last 24 hrs. Show	wers Weather today:	Rain			
Identify the macro-invertebrates with organisms that appear on the letter codes based on their abund	e tally sheet. Record the num	ng the identification aber of organisms be	card. We are only concerned clow and then assign them		
R(rare) = 1-9 organisms C(common) = 10-99 organism	s D(dominant)	= 100 plus organisms		
Group I — Sensative _0(_) Gilled snails _0(_) Hellgrammites _0(_) Mayfly nymph _0(_) Non net-spinning ca	_0	() Riffle beetle ac R) Stonefly nympl () Water Penny la	tults 1		
Group II – Somewhat sensitive O () Alderfly larvae 3 (R) Beetle larvae O () Clam O () Cranefly larvae O () Crayfish O () Damselfly nymph) Dragonfly nym) Fishfly larvae) Net-spinning ca (non case buil) Scuds) Sowbugs	ph addisfly larvae ders)		
Group III — Tolerant _0 () Aquatic worms _0 () Blackfly larvae _0 () Leeches		₹) Midge larvae) Snails (other)			

ontinue on to page 3

Biosurvey: Data Sheet (Page	s (2)		
Site ID: Williams Run – N	ear mouth of stre	eamDate:5/15/06	
41° 17′ 45.3″ 79°		THE STATE OF THE S	
Water Quality Rating	So to some		
			er og gregorieter og gregorieter. Er og skalle forskalle forskalle forskalle forskalle forskalle forskalle forskalle forskalle forskalle forskal
To calculate the index value,	, add the number o	f letters found in the three groups on the previous page	and multiply by the
indicated weighing factor.		•	
	\$\$000,0711,01011111111111111111111111111		talastalanaataan markamaan
Group I. Sensitive			
		# of R's, C's, and D's	مرز آهي ٿاڻي ۾ تعربي ج معربي معرف جي تاريخ جي تاريخ
		0(# of C's) x 5.6 ==	ه معمد کار در این معمد میراند. معمد در در معرفه معمد
		0 (# of D's) x 5.3 =	
	Sum of	f the Index Value for Group I= _5.0	
et place to a visit of the transport of the community of			
· · · · · · · · · · · · · · · · · · ·	ASSOCIATION OF THE PROPERTY OF		
Group II . Somewhat Sensiti	ve		
		# of R's, C's, and D's	
		1(# of R's) x 3.2 =3.2	
		0(# of C's) x 3.4 =	
		0(# of D's) x 3.0 =	
	Sum of th	ne Index Value for Group II=3.2	
			epolitica esta esta esta esta esta esta esta est
Group III. Tolerant			
		# of R's, C's, and D's	
		1 (# of R's) x 1.2 =1.2	
		0 (# of C's) x 1.1 =	
		- Allian - A	
		0(# of D's) x 1.0 =	
	Sum of the	Index Value for Group III=1.2	
To calculate the water quality	y score for the stre	am site, add together the index values for each group.	
The sum of these values equa	is the water quality	' SCOTE.	
	, н		
		Water Quality Score =9.4	
ing a filter of the second		is man and the amount of the state of the st	
Compare this score to the fol	lowing number ran	ges to determine the quality of your stream site.	
Good > 40	Fair 20-40	_X Poor < 20	
30000000000000000000000000000000000000		TEACH STATE OF THE	
Note: The tolerance grouping	js (Group I, II, III)	and the water quality rating categories were develope	a for streams in the
//iid-Atlantic states.		:	

Comments: Stream contained few attachment sites for macro-invertebrates. Sand and gravel were abundant

Biosurvey Data Sheet (page 2)	Macro-invertebra	te Survey	Rocky botton	n stream
Site name: Williams Run - off of Game Location: 41° 15' 37.5" 79° 57' 36.1 Monitor ID#s:iep1275 , efk6435, jak6	* XX	Date:	5/15/06	inematinismus
Weather in last 24 hrs. Showers	Weather today:	Rain		<u></u>
Identify the macro-invertebrates (to order with organisms that appear on the tally sletter codes based on their abundance as	heet. Record the numb			
R(rare) = 1-9 organisms C(commo	a) = 10-99 organisms	D(domin	ant) = 100 plus or	ganisms
Group I – Sensative _0 () Gilled snails _0 () Hellgrammites _0 () Mayfly nymph _0 () Non net-spinning caddisfly	0() Riffle beetl) Stonefly ny) Water Penn		
Group II — Somewhat sensitive O () Alderfly larvae O () Beetle larvae O () Clam O () Cranefly larvae O () Crayfish I (R) Damselfly nymph	0() Dragonfly r) Fishfly larv) Net-spinnin (non case) Scuds) Sowbugs	g caddistly larvae	
Group III – Tolerant _0 () Aquatic worms _0 () Blackfly larvae _0 () Leeches	1(R_0) Midge larva) Snails (other)		Source rich mm l'annouvrieux sienne.

Biosurvey: Data Sheet (Page	3)	
	ear mouth of stream _ Date:5/15/06	
Location: 41° 15' 37.5' Water Quality Rating	79° 57′ 36.1″	
SHEETHE FERNIES A. THEOLOGIC		
To calculate the index value,	add the number of letters found in the three groups on the previous page	and multiply by the
indicated weighing factor.		
Way and the contrate and the state of the st		
. Approximation and the second		
Group I. Sensitive		
	# of R's, C's, and D's	
	$\frac{1}{1}$ (# of R's) x 5.0 =5.0_	
	(# of C's) x 5.6 =	
	(# of D's) x 5.3 ==	
	Sum of the Index Value for Group I=_5.0	
Service (Service Service Servi		·avecanamannannini
Group II . Somewhat Sensiti	ve	
	# of R's, C's, and D's	
	1(# of R's) x 3.2 =3.2	
	0 (# of C's) x 3.4 =	
	0 (# of D's) x 3.0 =	
	Sum of the Index Value for Group II= 3.2	
<u> </u>		<u></u>
Group III. Tolerant		
	# of R's, C's, and D's	
	0(# of C's) x 1.1 =	
	0(# of D's) x 1.0 =	
	Sum of the Index Value for Group III=1.2	
	-	
To calculate the water quality	y score for the stream site, add together the index values for each group.	
The sum of these values equa	is the water quality score.	
	Water Quality Score =9.4	
Compare this score to the foll	lowing number ranges to determine the quality of your stream site.	
Good > 40	Fair 20-40 X Poor < 20	
	44-04-05	nd Kingso spikanosa pri nano sa Tina. Bko sa
	s (Group I, II, III) and the water quality rating categories were developed	in orcans ni ne
Mid-Atlantic states.		
Comments: There was abunda	ant flow from an upstream impoundment due to heavy rain in previous day:	; which may explain

the presence of the Damselfly nymph. Stream bottom showed abundant deposits of Iron Oxide.